# Wallowa County Community Sensitivity and Resilience

This section documents the community's sensitivity factors, or those community assets and characteristics that may be impacted by natural hazards, (e.g., special populations, economic factors, and historic and cultural resources). It also identifies the community's resilience factors, or the community's ability to manage risk and adapt to hazard event impacts (e.g., governmental structure, agency missions and directives, and plans, policies, and programs). The information in this section represents a snapshot in time of the current sensitivity and resilience factors in the community when the plan was developed. The information documented below, along with the findings of the risk assessment, should be used as the local level rationale for the risk reduction actions identified in Section 4 – Mission, Goals, and Action Items. The identification of actions that reduce a community's sensitivity and increase its resilience assist in reducing the community's overall risk, or the area of overlap in Figure G.1 below.

**⊠USGS Understanding Risk** Natural Hazard Vulnerable System Knowledge of Potential Catastrophic Exposure, Sensitivity and Resilience of: and Chronic Physical Events Risk Population Past Recurrence Intervals Economy of Future Probability · Land Use and Development Infrastructure and Critical Facilities · Speed of Onset Disaster Cultural Assets Magnitude Natural Resource Spatial Extent Ability, Resources and/or Willingness to: Mitigate Prepare Respond Recover Source: USGS-ONHW Research Collaboration, 2006

Figure G.1 Understanding Risk

Source: Oregon Natural Hazards Workgroup, 2006.

Deleted: \_\_\_\_ County

Deleted: Month Year

Deleted: 2

Page G1

# **Community Sensitivity Factors**

The following table documents the key community sensitivity factors in Wallowa County.

# **Population**

- Wallowa County has negative population growth (-1.3% change from 2000-2005) and an increasing number of persons aged 65 and above. In 2005, 20% of the population was 65 years or older; in 2025, 25% of the population is expected to be 65 years or older. Elderly individuals require special consideration due to their sensitivities to heat and cold, their reliance upon transportation for medications, and their comparative difficulty in making home modifications that reduce risk to hazards.
- 1% of the total population over age five in Wallowa County speaks English less than "very well."
- Community organizations that serve vulnerable populations are concerned with the lack of emergency transportation and services available to persons with special needs.
- Wallowa Lake attracts tourists in both the summer and fall. Populations in Joseph and Enterprise temporarily increase during these seasons. Temporary increases in populations place heightened demands on emergency response systems; additionally, uninformed hikers and campers may increase the community's risk to wildfire.
- Homeowners adjacent to or within floodplains are particularly susceptible to flood; Wallowa County's Flood Insurance Rate Maps (FIRMS) have not been updated since 1988. The County is concerned that areas technically "outside" of the floodplain are now within it.
- All buildings and homes within Wallowa County, and particularly those on the
  valley floor, are subject to severe weather, including ice and snow storms, lightning
  storms, and hail, heavy rain, and fast winds. Information pertaining to weatherrelated hazards and mitigation techniques would be helpful for new home-owners
  and developers in the area.

### **Economic Assets**

- According to the Northeast Oregon Economic Development District's Comprehensive Economic Development Strategy, "the overall social and economic impact of timber harvest reductions has been more pronounced in Wallowa County than in Baker and Union counties due to Wallowa County's smaller and less diversified economy." None of Wallowa County's three mills are currently in operation. An economy that is heavily dependant on a few key industries may have a more difficult time recovering after a natural disaster than one with a more diverse economic base.
- According to the Northeast Oregon Economic Development District's
   Comprehensive Economic Development Strategy, "tourism continues to be one of
   the primary diversifications of an otherwise resource-dependent economy. Tourism
   jobs grew at a much faster rate for the last half of the 1990s compared to the early
   1990s. Second home development has increased as a component of the tourist

| C | eleted: | 2 |
|---|---------|---|
| E | eleted: | _ |

industry." Many Wallowa Lake businesses profit from and rely on tourism to stay in businesses; both floods and wildfire threaten their ability to remain open. The area at the south end of the lake has not seen wildfire for 30-40 years, and the build-up of fuels will eventually ignite.

- "The quality of life in the [region] has been identified by residents as one of the major assets of the area and is expected to help attract new businesses." – Northeast Oregon Economic Development District
- Major employers include the city school districts, VEMCO (fabricated plate metal
  products), the Wallowa County Chieftan, the Manual Museum and Valley Bronze of
  Joseph, Wallowa Forest Products, and the Alpine House Center for Assisted Living,
  as well as the Hospital, USFS, and County and State Government.
- Wallowa County supports a variety of small, locally-owned businesses through
  which a number of workers are employed. Small businesses are more susceptible to
  financial uncertainty than their larger counterparts. Natural disasters will thus have
  a bigger impact on smaller businesses, unless they preemptively and proactively
  increase resilience.

## Cultural and Historic Assets

• The National Register of Historic Places lists ten buildings in Wallowa County. Additional cultural and recreational attractions include Chief Joseph Days (annual rodeo in July), Alpenfest, Car Cruise, Arts Festival, Fishtrap Writers Gathering (July and February), a golf course, Wallowa Mountain Quilt Show (June), Joseph Fly-in and Blues Concert, Wallowa Lake State Park, Wallowa-Whitman National Forest, Eagle Cap Wilderness Area, and the Hells Canyon National Recreational Area.

### Critical Facilities & Infrastructure

- Wallowa Lake State Park has not seen wildfire for 30-40 years. The Forest Service
  is working on fuels reductions, but under the right conditions, the build-up of fuels
  will eventually ignite. Access to this area is extremely limited and presents a major
  vulnerability; with only one access road, summer tourists and residents may have
  difficulty evacuating in an emergency event.
- The Dam at Wallowa Lake is nearly 100 years old, and is in dire need of renovation. If the dam fails, the community of Joseph will flood, and farmers/ranchers within the county will lose a valuable irrigation source.
- As of January 2007, Wallowa County has a new hospital in Enterprise. The old hospital will become a nursing home and may house Alzheimer's patients.
- In the unincorporated community of Troy, there's an old truss bridge that was originally built for vehicular traffic, but can currently sustain no more than foot traffic. This bridge connects the community to the school. Further south is a bridge that's suitable for traffic. Should the truss bridge fail (from wear and tear or flooding), which it soon will, then residents will have to travel a fair distance to get to the school (i.e., drive south for a few miles, and then back north to the same latitude across the river).

Deleted: \_\_\_\_ County

Deleted: Month Year

Deleted: 2

- The subdivision of Imnaha River Woods (25 miles upriver of Imnaha with 10-15 homes) has a 60ft flat bridge (made from a flat railroad-car) that residents must cross when entering or leaving their development. Should the Imnaha River flood, the bridge will likely fail.
- There are high schools in Joseph, Enterprise, and Wallowa and elementary schools in each of the cities, plus Troy and Imnaha. Lostine has the Providence Academy (religious school), which is where the old public school was located. Students from Imnaha attend Joseph's schools; students from Troy attend Enterprise's high school, and students from Lostine are split between Wallowa and Enterprise's school systems.
- There are frequent rock slides at Wallowa Lake on its west side; the county has done exploratory work to create an access route / right of way from the west for evacuation purposes (landslide, fire, etc.), but private landowners have successfully prevented this from happening.
- Minor rock slides along the Imnaha River occur daily. Roads tend to be sited at the bottom of canyons for ease of construction.
- Transmission lines run from the Hell's Canyon and Oxbow Dam to the Imnaha Valley; a new fiber optic line will come up through the canyon from the town of Minam.
- A number of areas in Wallowa County do not accommodate cell phones. These areas include the unincorporated communities of both Imnaha and Troy.
- Wallowa County has two airports: one in Enterprise (city airport), and one in Joseph (state airport).
- Enterprise, Wallowa, and Joseph have water treatment facilities; Enterprise is in the
  process of upgrading its facility; Lostine is working on building a new water system.
- Highway connections between Baker and Wallowa Counties have closed due to wildfires. Closures have lasted long enough that Wallowa County has resultantly seen decreases in tourism and negative effects to both counties' economies.
- In Wallowa County, wildland fire protection is provided by the Oregon Department
  of Forestry, US Forest Service Wallowa Fire Zone. Structural fire protection is
  offered by two rural fire departments and three city fire departments: Wallowa Lake
  RFPD, Wallowa RFPD, City of Joseph, City of Lostine, and the City of Enterprise.

### Natural Resources

- Water issues, in both quality and quantity, are of concern. These issues include
  potential dam failure, increased demand, and regulations that could have a
  disproportionate effect on agricultural versus urban uses.
- Wallowa County includes parts of the Wallowa-Whitman National Forest, the Eagle Cap Wilderness Area, and Hells Canyon Recreational Area. Wallowa Lake is a major tourist destination during late spring and summer months.
- Wallowa Resources, a non-profit organization in Wallowa County, has identified
  forest health as a concern for wildfire particularly the increase in standing and
  downed dead wood within the county's forests. According to the organization,
  Wallowa County has experience recurring large-scale wildfire events since 1986 that

Deleted: 2

Deleted:

post threats to the area's natural resources, community, public health and safety, and economic development opportunities.

## Land Use and Development

- "A lack of affordable housing is seen as a weakness in Baker, Union [and Wallowa] counties. Rents are increasing quickly in Wallowa County making rental housing difficult to afford for lower wage workers. Run-down areas in some communities are not being addressed through clean-up or improvement programs" NEOEDD.
- Personal homes at the head of Wallowa Lake (south end) have been destroyed by flooding from the Wallowa River.
- The City of Enterprise has experienced flooding issues with both the Wallowa River and Prairie Creek. The city is concerned about potential damages to sewer lines.
- The Grande Ronde River has caused flooding damage in the unincorporated town of Troy.
- The Imnaha River has damaged homes (several in 1997) and roads. Some homes have resultantly been moved to higher ground.

# **Community Resilience Factors**

The following documents the key community resilience factors in Wallowa County including a description of the local government's structure, existing plans and policies, and community organizations and programs.

## **Government Structure**

Wallowa County employs a county clerk, District Attorney, Sheriff, Treasurer, and three commissioners, along with the following departments:

### **Emergency Services**

The Wallowa County Department of Emergency Services assists in maintaining community well-being through disaster mitigation, preparedness, response, and recovery activities. The Department: 1) Serves as the point of contact for emergency and disaster questions or issues; 2) Provides hazard education and loss reduction program information; 3) Facilitates emergency and disaster planning efforts; 4) Promotes community disaster preparedness; 5) Coordinates and responds to emergency and disaster situations; 6) Assists in community disaster recovery opportunities.

Public Works

The Wallowa County Public Works Department includes the Roads Department, Solid Waste Department, Parks Department, and Vegetation Department.

### Road Department

The Road Department's goal is to ensure that the traveling public has a safe and efficient roadway system. The maintenance duties include, but are not limited to, asphalt and gravel road maintenance, snow removal, bridge maintenance and general right-of-way maintenance. The Solid Waste Department maintains the

Deleted: \_\_\_\_\_ County

Deleted: Month Year

Deleted: 2

County's landfills; the Parks Department maintains Wallowa County Park and the north end of Wallowa Lake; The Vegetation Department serves to protect and conserve the County's agricultural lands, natural resources, wildlife habitat and wilderness areas from the invasion and proliferation of exotic noxious weeds.

### Planning

The Wallowa County Planning Department is responsible for preparation and maintenance of the county's land use plan and zoning ordinances, administration and implementation of the regulations, processing public requests for special district annexations, and road creations and vacations. The county land use plan is periodically reviewed and updated through a public review process. Department staff provides information, application assistance and documentation on the regulations to the general public. The department also provides assistance to the County Planning Commission and Board of Commissioners when they are involved in land use regulation decisions.

# **Existing Plan & Policies**

Communities often have existing plans and policies that guide and influence land use, land development, and population growth. Such existing plans and policies can include comprehensive plans, zoning ordinances, and technical reports or studies. Plans and policies already in existence have support from local residents, businesses and policy makers. Many land-use, comprehensive, and strategic plans get updated regularly, and can adapt easily to changing conditions and needs.

The Natural Hazards Mitigation Plan includes a range of recommended action items that, when implemented, will reduce the county's vulnerability to natural hazards. Many of these recommendations are consistent with the goals and objectives of the county's existing plans and policies. Linking existing plans and policies to the Natural Hazards Mitigation Plan helps identify what resources already exist that can be used to implement the action items identified in the Plan. Implementing the natural hazards mitigation plan's action items through existing plans and policies increases their likelihood of being supported and getting updated, and maximizes the county's resources.

The following are existing plans and policies already in place within the community. A table further defining each of these plans and policies has been included at the end of this section.

- Wallowa Comprehensive Land Use Plan
- Wallowa County Community Wildfire Protection Plan
- Wallowa County Land Development Ordinance
- Salmon Recovery Plan
- Grande Ronde Subbasin Plan
- Imnaha Subbasin Management Plan
- Wallowa County Transportation System Plan

# **Community Organizations and Programs**

Social systems can be defined as community organizations and programs that provide social and community-based services, such as health care or housing assistance, to the public. In planning for natural hazard mitigation, it is important to know what social systems exist within the community because of their existing

Deleted: 2

connections to the public. Often, actions identified by the plan involve communicating with the public or specific subgroups within the population (e.g. elderly, children, low income). The County can use existing social systems as resources for implementing such communication-related activities because these service providers already work directly with the public on a number of issues, one of which could be natural hazard preparedness and mitigation.

The following organizations are active within the community and may be potential partners for implementing mitigation actions:

- Alpine House
- Building Healthy Families
- Community Connections of Wallowa County
- Eagle Cap Resource Conservation and Development Council
- Elks Lodge
- Enterprise Hometown Improvement Group
- Ferguson Care Center
- For Man Kind
- Joseph Chamber of Commerce
- Pioneer Guest Home Facility
- Umatilla-Morrow Head Start, Inc.
- Wallowa County Business Facilitation
- Wallowa County Chamber of Commerce
- Wallowa County Extension Office
- Wallowa County Hay Growers Association
- Wallowa Family & Youth Center
- Wallowa Land Trust
- Wallowa Memorial Hospital Home Health/Hospice Wallowa County Health Care District
- Wallowa Mountain Medical Clinic
- Wallowa Resources
- Wallowa Valley Center for Wellness
- Winding Waters Clinic

A table including information on each organization or program's service area, types of services offered, populations served, and how the organization or program could be involved in natural hazard mitigation is included at the end of this section. The three involvement methods are defined below.

- Education and outreach organization could partner with the community to educate the public or provide outreach assistance on natural hazard preparedness and mitigation.
- Information dissemination organization could partner with the community to provide hazard-related information to target audiences.
- Plan/project implementation organization may have plans and/or policies that may be used to implement mitigation activities or the organization could serve as the coordinating or partner organization to implement mitigation actions.

| Deleted: Month Year  Deleted: 2 | Deleted:           | County   |
|---------------------------------|--------------------|----------|
| Deleted: 2                      | <b>Deleted:</b> Mo | nth Year |
|                                 | Deleted: 2         |          |

# **Existing Mitigation Activities**

Existing mitigation activities include current mitigation programs and activities that are being implemented by the community in an effort to reduce the community's overall risk to natural hazards. Documenting these efforts can assist the community in better understanding its risk and can assist in documenting successes.

<u>HMGP 1160.0016</u> – Flooding along the Imnaha River on January 1, 1997 damaged residences and public infrastructure, and caused river-bank erosion and debris flow. This HMGP-funded project elevated three homes and purchased two conservation easements. The final project report and field inspection were completed on June 28, 2001 by M. Marmor from Wallowa County, as well as J. Antilla, R. Carlson, and D. Sigrist from OEM.

<u>Sept., 2002:</u> Wallowa County received the official "Storm Ready" designation. "Storm Ready," a program administered by the National Weather Service, helps local emergency management officials prepare their cities or counties to be ready before severe weather threatens the area. (Wallowa County Chieftain)

Deleted: 2

Deleted:

<sup>&</sup>lt;sup>i</sup> Burby, Raymond J., ed. 1998. Cooperating with Nature: Confronting Natural Hazards with Land-Use Planning for Sustainable Communities.

| Name   | Date of<br>Last<br>Revision | Author/Owner  | Description  | Relation to Natural Hazard Mitigation  |
|--|-----------------------------|---|--|--|
| Wallowa County<br>Comprehensive Land Use<br>Plan     | 2003                        | Wallowa County<br>Planning Department   | The basic purposes of the plan are to protect the custom, culture, and community stability of the county; maintain the agricultural and timber basis of the county, to accommodate anticipated development, to make provisions for those uses which may be needed by the county, but which may have such undesirable characteristics as noise, smoke, and odor | Article 25 titled "flood and natural hazards" outlines the following purpose: "The purpose of the flood and natural hazards article is to provide additional restrictions upon uses permitted outright or conditionally in the underlying zones in order to minimize public and private losses due to flood conditions and other natural hazards and to promote the public health, safety, and general welfare." |
| Wallowa County Community<br>Wildfire Protection Plan | Apr-05                      | Wallowa County Board of Commissioners, Oregon Department of Forestry, Wallowa County Emergency Services, and the county's structural fire departments | The mission statement reads: "To assist in coordination of the resource management of lands within Wallowa County in a manner that protects communities and local values at risk from wildfire, enhances local economic benefit and maintains or enhances ecological condition   | A CWPP can serve as the wildfire hazard annex of an all-hazard mitigation plan. Actions documented in a CWPP should be included in the local mitigation plan as well.  |
| Wallowa County Land<br>Development Ordinance         | 2003                        | Wallowa County<br>Planning Department   | The purpose of this ordinance is to implement the Wallowa County Land Use Plan through a comprehensive system of land use, land division and land improvement regulations designed to conserve and protect the land, air and water resources of the county and to promote the health, safety and welfare of its citizens.                                      | Development ordinances can be used to implement regulatory mitigation actions aimed at directing future development away from known hazard areas.  |
| Salmon Recovery Plan                                 | Aug-93                      | Wallowa County - Nez<br>Perce Tribe   | The Plan sets forth a plan to restore and maintain habitat for Chinook salmon and potentially, other salmonid fish in Wallowa County   | Salmon Recovery plans may be used to implement actions that provide multi-objective benefits including habitat restoration and floodplain management.  |

| Name                               | Date of<br>Last<br>Revision | Author/Owner  | Description  | Relation to Natural Hazard Mitigation   |
|------------------------------------|-----------------------------|---|--|---|
| Grande Ronde Subbasin Plan         | May-04                      | Grande Ronde Model<br>Watershed Program                                       | The plan examines the subbasin from both an historical and a contemporary perspective, outlining factors such as hydroelectric dams and making other modifications (roads, rip rap, etc.) to riparian zones. The plan outlines goals for how to shape usage of the subbasin in the future. | The plan refers to wildlife habitat restoration in the flood plain as an issue to consider for future management of the subbasin. Flood mitigation may be considered in tandem with restoring the floodplain for wildlife or other purposes.  |
| Imnaha Subbasin<br>Management Plan | 2004                        | Nez Perce Tribe,<br>Wallowa County Natural<br>Resources Advisory<br>Committee |  | The plan discusses the need to restore the floodplain for the purpose of preserving and restoring riparian habitat for plants and animals. Restoring the floodplain can be thought of as a multi-objective measure in which flood mitigation may also tie into other concerns like habitat restoration. |

| Name   | Date of<br>Last<br>Revision | Author/Owner                          | Description  | Relation to Natural Hazard Mitigation  |
|--|-----------------------------|---------------------------------------|--|--|
| Wallowa County<br>Transportation System Plan | 2001                        | Wallowa County<br>Planning Department | The Wallowa County Transportation System Plan (TSP) guides the management of existing transportation facilities and the design and implementation of future facilities for the next 20 years. This Transportation System Plan constitutes the transportation element of the County's Comprehensive Plan and satisfies the requirements of the Oregon Transportation Planning Rule established by the Department of Land Conservation and Development. It identifies and prioritizes transportation projects for inclusion in the Oregon Department of Transportation's (ODOT's) Statewide Transportation Improvement Program (STIP). | The Transportation Plan may be a resource to identify which roads and transportation systems are most vulnerable to natural disasters. Likewise, the TSP can be utilized to implement mitigation measures aimed at protecting "transportation disadvantaged" populations in emergency situations. When updated in 2021, the TSP can also include mitigation elements in its implementation considerations. |
| Wallowa County Flood                         |                             |                                       |  |  |

Insurance Study

Wallowa County State Parks Master Plan

|  |   |                | Populations Served |          |          |          |                            |          |            |  |
|--|---|----------------|--------------------|----------|----------|----------|----------------------------|----------|------------|--|
| Name and Contact Information   | Description   | Service Area   | Businesses         | Children | Disabled | Elders   | English Second<br>Language | Families | Low Income | Involvement with<br>Natural Hazard<br>Mitigation     |
| Alpine House<br>204 N Park Street<br>Joseph, OR 97846<br>Tel: 541-432-7402                               | Assisted Living Residence   | Wallowa County |                    |          |          | ✓        |                            |          |            | Information dissemination                            |
| Building Healthy Families<br>107 N River St D<br>Enterprise, OR 97828 - 1142                             | Family assistance/family counseling   | Wallowa County |                    |          |          |          |                            | ✓        |            | Information dissemination                            |
| Community Connections of<br>Wallowa County<br>702 NW First St.<br>Enterprise, OR 97828                   | Supporting and assisting senior citizens, children, low income persons, and persons with disabilities in attaining basic human needs and becoming more self-sufficient. | Wallowa County |                    | <b>✓</b> | <b>✓</b> | <b>✓</b> |                            |          | <b>✓</b>   | Information dissemination                            |
| Eagle Cap Resource<br>Conservation and<br>Development Council<br>sdlkfsj<br>Enterprise, OR 97828<br>Tel: | Assists persons and organizations in Baker, Union and Wallowa counties via community based partnerships and networks for the benefit of present and future generations. | Wallowa County | ✓                  |          |          |          |                            |          |            | Education and outreach     Information dissemination |

|   |   |                | Populations Served |          |          |          |                            |          |            |  |
|---|---|----------------|--------------------|----------|----------|----------|----------------------------|----------|------------|--|
| Name and Contact Information  | Description   | Service Area   | Businesses         | Children | Disabled | Elders   | English Second<br>Language | Families | Low Income | Involvement with<br>Natural Hazard<br>Mitigation                                     |
| Elks Lodge<br>211 W North St<br>Enterprise, OR 97828 - 1038<br>Tel: 541-426-1829          | The Benevolent and Protective Order of Elks of the United States of America will serve the people and communities through benevolent programs, demonstrating that Elks Care and Elks Share. | Wallowa County |                    | ✓        | <b>✓</b> | <b>✓</b> |                            | ✓        | ✓          | Information dissemination  |
| Ferguson Care Center<br>104 Holmes<br>Wallowa, OR 97857<br>Tel: 541-886-2008              | Assisted Living Residence   | Wallowa County |                    |          |          | <b>√</b> |                            |          |            | Information dissemination  |
| For Man Kind  | Social and Welfare Services   | Wallowa County |                    | ✓        | ✓        | ✓        |                            | ✓        | ✓          | Information dissemination  |
| Joseph Chamber of<br>Commerce<br>102 E 1st<br>Joseph, OR 97846<br>Tel: 541-432-1015       | Provide economic development assistance to local businesses.  | Joseph         | <b>✓</b>           |          |          |          |                            |          |            | Education and outreach     Information dissemination     Plan/project implementation |
| Pioneer Guest Home<br>Facility<br>101 E Main<br>Enterprise, OR 97828<br>Tel: 541-426-4222 | Adult Residential Treatment   | Wallowa County |                    |          |          | ✓        |                            |          |            | Information dissemination  |

|   |  |   |            | Pop      | oulat    | ions   | Ser                        | ved      |            |   |
|---|--|---|------------|----------|----------|--------|----------------------------|----------|------------|---|
| Name and Contact Information  | Description  | Service Area  | Businesses | Children | Disabled | Elders | English Second<br>Language | Families | Low Income | Involvement with<br>Natural Hazard<br>Mitigation  |
| Umatilla-Morrow Head<br>Start, Inc.<br>110 NE 4th<br>Hermiston, OR 97838<br>Phone: 541-564-6878   | Early Head Start, Oregon Head<br>Start PreKindergarten   | Grant, Gilliam,<br>Morrow,<br>Sherman,<br>Umatilla,<br>Wallowa, and<br>Wasco Counties |            | <b>✓</b> |          |        |                            |          |            | Education and outreach     Information dissemination  |
| Wallowa County Business Facilitation PO Box 997 Joseph, OR 97846 Tel: 541-426-5858  | Provides free and confidential business management coaching to anyone who is serious about a business idea in Wallowa County, OR . This is accomplished through a network of volunteer board members, resource people and a Business Facilitator contractor. | Wallowa County  | ✓          |          |          |        |                            |          |            | Information dissemination   |
| Wallowa County Chamber of Commerce P.O. Box 427 115 Tejaka Lane Enterprise, Oregon 97828 Phone: 541-426-4622/800-585-4121 Fax: 541-426-2032 vicki@wallowacounty.org (executive director, Vicki Searles) | Provide economic development assistance to local businesses.   | Wallowa County  | ✓          |          |          |        |                            |          |            | <ul> <li>Education and outreach</li> <li>Information dissemination</li> <li>Plan/project</li> <li>implementation</li> </ul> |

|   |  |                |            | Pop      | oulat    | ions   | s Ser                      | ved      |            |   |
|---|--|----------------|------------|----------|----------|--------|----------------------------|----------|------------|---|
| Name<br>and Contact Information   | Description  | Service Area   | Businesses | Children | Disabled | Elders | English Second<br>Language | Families | Low Income | Involvement with<br>Natural Hazard<br>Mitigation  |
| Wallowa County Extension Office 668 NW 1st Enterprise OR 97828 Tel: 541-426-3143 Fax: 541-426-0243            | Provides research-based knowledge and education that focus on strengthening communities and economies, sustaining natural resources, and promoting healthy families and individuals. | Wallowa County | <b>✓</b>   |          |          |        |                            |          |            | <ul> <li>Education and outreach</li> <li>Information dissemination</li> <li>Plan/project</li> <li>implementation</li> </ul> |
| Wallowa County Hay<br>Growers Association<br>85381 Bicentennial Lane<br>Joseph, OR 97846<br>Tel: 541-432-3735 | Business Association   | Wallowa County | ✓          |          |          |        |                            |          |            | Information dissemination   |
| Wallowa Family & Youth Ctr<br>83346 Joseph Hwy<br>Joseph, OR 97846 - 8150                                     | Resource for children and families   | Wallowa County |            | ✓        |          |        |                            | ✓        |            | Information dissemination   |
| Wallowa Land Trust<br>Box A<br>Joseph, OR 97846<br>Tel: 541-426-8053  | To work cooperatively with local landowners to protect the rural nature of the Wallowa Country.  | Wallowa County | ✓          |          |          |        |                            | ✓        |            | Education and outreach     Information dissemination     Plan/project implementation  |

|  |  |                |            | Pop      | oulat    | ions     | Ser                        | ved         |            |  |
|--|--|----------------|------------|----------|----------|----------|----------------------------|-------------|------------|--|
| Name<br>and Contact Information  | Description  | Service Area   | Businesses | Children | Disabled | Elders   | English Second<br>Language | Families    | Low Income | Involvement with<br>Natural Hazard<br>Mitigation |
| Wallowa Memorial Hospital<br>Home Health/Hospice<br>Wallowa County Health<br>Care District<br>404 NE 1st Street<br>Enterprise, OR 97828<br>Tel: 541-426-9060 | Hospice Care for people suffering from advanced illnesses and their families | Wallowa County |            | <        | <b>\</b> | ✓        |                            | <b>&gt;</b> | ✓          | Information dissemination                        |
| Wallowa Mountain Medical<br>Clinic<br>100 N. East Street/ PO Box<br>1038<br>Joseph, OR 97846<br>Tel: 541-432-7777  | Medical clinic   | Wallowa County |            | <b>√</b> | <b>✓</b> | <b>✓</b> |                            |             | ✓          | Information dissemination                        |

|  |   |              |             | Pop      | oulat    | ions   | s Ser                      | ved         |            |  |
|--|---|--------------|-------------|----------|----------|--------|----------------------------|-------------|------------|--|
| Name<br>and Contact Information  | Description   | Service Area | Businesses  | Children | Disabled | Elders | English Second<br>Language | Families    | Low Income | Involvement with<br>Natural Hazard<br>Mitigation                                     |
| Wallowa Resources<br>200 W North St<br>Enterprise, OR 97828<br>Tel: 541-426-8053 | Wallowa Resources works through partnerships with a diverse group of people to design and realize a new, healthier, rural community. Wallowa Resources is an active member of the Wallowa County Natural Resources Advisory Committee and Chairs the Wallowa County Community Wildfire Protection Plan sub-committee. Wallowa Resources is also an active partner with both USFS and ODF on forest health projects, including forest condition assessments, fuel reduction and defensible space activities. |              | <b>&gt;</b> |          |          |        |                            | <b>&gt;</b> |            | Education and outreach     Information dissemination     Plan/project implementation |

|   |   |                | Populations Served |          |             |          |                            |          |            |  |
|---|---|----------------|--------------------|----------|-------------|----------|----------------------------|----------|------------|--|
| Name<br>and Contact Information   | Description   | Service Area   | Businesses         | Children | Disabled    | Elders   | English Second<br>Language | Families | Low Income | Involvement with<br>Natural Hazard<br>Mitigation |
| Wallowa Valley Center for<br>Wellness<br>201 SW 1st St<br>Enterprise, OR 97828<br>Tel: 541-426-4524 | Confidential counseling services; provides a comprehensive program of community mental health services, alcohol and drug services and services to persons who have developmental disabilitites or behavioral difficulties | Wallowa County |                    | <b>√</b> | <b>√</b>    | ✓        |                            |          |            | Information dissemination                        |
| Winding Waters Clinic<br>203 E Main<br>Wallowa, OR 97885<br>Tel: 541-886-2431                       | Medical clinic  | Wallowa County |                    | <b>✓</b> | <b>&gt;</b> | <b>✓</b> |                            |          | <b>√</b>   | Information dissemination                        |

# **Wallowa County Fact Sheet**

# **Wallowa County:**

3153 sq miles

Percent State and Federal Ownership: 57.6%

# **Recreational Amenities:**

Chief Joseph Days (July, annual rodeo) Alpenfest (September) Car Cruise (June, July) Arts Festival (summer)

Fishtrap Writers Gathering (July and

February)

Golf driving range

Wallowa Mountain Quilt Show (June) Joseph Fly-in and Blues Concert (August) Wallowa Lake State Park Wallowa-Whitman National Forest

wanowa-windhan Nadonai Pole

Eagle Cap Wilderness area

Hells Canyon National Recreational Area

# **Economic Development and Employment Principal Industries:**

Forestry

Source: Oregon Employment Department, Covered Employment and Payroll Reports, 1998

# **Local and Regional Economic Development Organizations**

City of Enterprise

Enterprise Hometown Improvement Group

Wallowa County Chamber of Commerce

Northeast Oregon Economic Development District

Economic & Community Development Department Regional Development Officer

City of Joseph

City of Lostine

City of Wallowa

# Agricultural Products of the Area (Top 3 largest gross farm sales):

Cattle and calves, hays and forage, specialty products Source: Oregon State University, Extension Economic Information Office

# **Economic Indicators**

| Economic Indicators  |                |           | Oregon            |                   |                   |  |
|--|----------------|-----------|-------------------|-------------------|-------------------|--|
|  | Wallowa County |           |                   |                   |                   |  |
|  | 2001           | 2002      | 2000              | 2001              | 2002              |  |
|  |                |           |                   |                   |                   |  |
| Population   | 7,100          | 7,150     | 3,421,399         | 3,471,700         | 3,504,700         |  |
| Labor Force  | 3,374          | 3,467     | 1,802,938         | 1,793,773         | 1,840,133         |  |
| Total Employment   |                |           | 1,715,453         | 1,679,914         | 1,701,390         |  |
| Unemployment   | 364            | 324       | 87,485            | 113,859           | 138,743           |  |
| Unemployment Rate  | 10.8%          | 9.3%      | 4.9%              | 6.3%              | 7.5%              |  |
| Non-Farm Payroll Employment  | 2,250          | 2,340     | 1,606,800         | 1,596,100         | 1,572,500         |  |
| Total Covered Employment   | 2,212          | 2,331     | 1,607,944         | 1,596,943         | 1,573,083         |  |
| Total Covered Payroll (\$ thousands county/ \$ millions state)       | \$50,565       | \$59,835  | \$52,701          | \$53,021          | \$52,989          |  |
| Ave. Annual Payroll Per Employee                                     | \$22,860       | \$25,669  | \$32,776          | \$33,202          | \$33,684          |  |
| Number of Business Units   | 371            | 382       | 108,432           | 111,353           | 113,097           |  |
| Total Personal Income (\$ millions)                                  | \$161,750      | \$177,564 | \$94,999          | \$98,500          | \$101,358         |  |
| Annual Per Capita Personal Income                                    | \$             | \$25,076  | \$27,649          | \$28,400          | 28,792            |  |
| Assessed Value of Property (\$ millions)                             | \$0            | \$608     | \$198,911         | \$210,435         | \$219,878         |  |
| Residential Construction<br>Building Permits<br>Value (\$ thousands) | 0<br>\$0       | O<br>N/A  | 19,877<br>\$2,533 | 21,049<br>\$2,985 | 22,186<br>\$3,347 |  |
| Travel Expenditures (\$ millions)                                    | \$0            | \$21,600  | \$6,133           | \$6,128           | \$6,208           |  |
| Travel-Related Employment  | 0              | 550       | 89,800            | 91,100            | 90,200            |  |

Sources: Oregon Employment Department; Center for Population Research & Census, PSU; U.S. Census Bureau; Bureau of Economic Analysis; Oregon Tourism Commission; Oregon Department of Revenue; Oregon Economic and Community Development Department.

# **Special Districts and Associations**

Wallowa Soil and Water Conservation District Wallowa Valley Improvement District #1 Lower Valley Water Improvement District Wallowa County Emergency Services District Wallowa County Health Care District Wallowa Lake County Service District Wallowa Rural Fire Protection District Evergreen Water/Sewer District

# **Communications Resources**

Local Newspapers:

Wallowa County Chieftain TV Stations:

The Observer Joseph receives Portland and Spokane, WA

stations

Regional Newspapers: PBS

Wallowa County Chieftan Inc Available Cable Television:

The Oregonian Crestview Cable

La Grande Observer

Telephone Service Provider(s):

Radio Stations: Verizon Northwest

KWVR Enterprise Union Wallowa Telephone Company KLBM La Grande

1 am station, 2 public stations Number of Internet Service Providers: 2

Wallowa Lake County Service District Wallowa Rural Fire Protection District

Wallowa County Health Care District Evergreen Water/Sewer District

# **Historic Listings**

Barnard, Dr. J. W., Building and First National Bank of Joseph (added 1991); 012-014
 Main St.; Joseph

• Billy Meadows Guard Station (added 1991); NE of Red Hill summit, Wallowa-Whitman NF; Joseph

• Burnaugh Building (added 1993); 107 N. River St., Enterprise

• College Creek Ranger Station (added 1991); Imnaha R., Wallowa-Whitman NF; Imnaha

• First Bank of Joseph (added 1978); 2<sup>nd</sup> and Main Sts.; Joseph

• Flora School (added 1997); 82744 Church St.; Flora

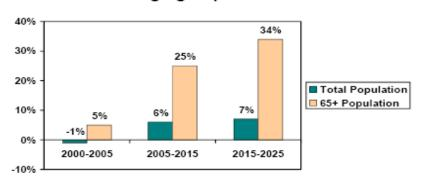
• Gotter Hotel (added 1994); 301 W. Main St.; Enterprise

• Hells Canyon Archeological District (added 1984); Imnaha

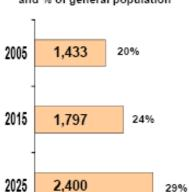
• Hunter-Morelock House (added 1985); 104 Holmes St.; Wallowa

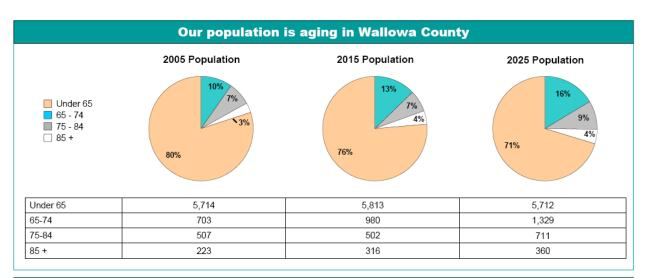
• Kirkland Lookout Ground House (Guard Station) (added 1991); E of Joseph Cr., Wallowa-Whitman NF; Joseph

# Growth Rate Of Wallowa County's Aging Population



# Wallowa County Projected 65+ Population and % of general population





### Will our facilities meet the needs of Wallowa County seniors? Facility Type Count Available Occupied Physicians per 1000 (2004 Data) 0.98 Hospitals 0 **Community Facilities** 6 46 38 Nursing Homes 1 32 28

http://www.oregon.gov/DHS/spwpd/ltc/fltc/data/wallowa.pdf

| Basic<br>Information | Incorporated | Distance<br>to La<br>Grande<br>(miles) | Elevation | Monthly<br>Average<br>Low | Monthly<br>Average<br>High | Hottest<br>Month | Coldest<br>Month | Driest<br>Month | Wettest<br>Month |
|----------------------|--------------|--|-----------|---------------------------|----------------------------|------------------|------------------|-----------------|------------------|
| Enterprise           | 1889         | 65                                     | 3880      | 12                        | 78                         | July             | December         | September       | May              |
| Joseph               | 1887         | 73                                     | 4100      | 21                        | 78                         | August           | December         | October         | May              |
| Lostine              | 1903         | 56                                     | 3200      | 18                        | 85                         | July             | January          | July            | January          |
| Wallowa              | 1899         | 43                                     | 2923      | 18                        | 85                         | July             | January          | July            | December         |

| Population     | 1980 | 1990 | 1998 | 1999 | 2000 | 2001 |
|----------------|------|------|------|------|------|------|
| Enterprise     | 2003 | 1905 | 2050 | 2050 | 1895 | 1890 |
| Joseph         | 999  | 1073 | 1260 | 1270 | 1054 | 1060 |
| Lostine        | 250  | 231  | 230  | 230  | 263  | 260  |
| Wallowa        | 847  | 748  | 745  | 830  | 869  | 870  |
| Wallowa County | 7273 | 6911 | 7200 | 7200 | 7226 | 7100 |

# Number of Manufacturing Companies:

| Enterprise     | 7  |
|----------------|----|
| Joseph         | 1  |
| Lostine        | 1  |
| Wallowa        | 2  |
| Wallowa County | 31 |

| Communities Participating in the National Flood<br>Plan |            |           |            |  |  |
|---|------------|-----------|------------|--|--|
|   | Initial    | Current   | Regular or |  |  |
|   | FIRM       | Effective | Emergency  |  |  |
| Community Name  | Identified | Мар       | Date       |  |  |
| Enterprise  | 1/23/1976  | 2/17/1988 | 2/17/1988  |  |  |
| Joseph  | 12/5/1975  | 2/17/1988 | 2/17/1988  |  |  |
| Lostine   | 11/8/1974  | 2/17/1988 | 2/17/1988  |  |  |
| Wallowa   | 4/23/1976  | 2/17/1988 | 2/17/1988  |  |  |
| Wallowa County  | 6/28/1977  | 2/17/1988 | 2/17/1988  |  |  |

| Water<br>Supply | Operator        | Age of<br>Water<br>System | Plans for Upgrading or Expanding   |
|-----------------|-----------------|---------------------------|--|
|                 | City of         | -                         |  |
| Enterprise      | Enterprise      | 1936                      |  |
| Joseph          | City of Joseph  | 1992                      | Currently being evaluated  |
| Lostine         | Shawn Young     | 1970                      | The City is doing a water feasibility study to improve the water system. Water lines in parts of the City are being replaced |
| Wallowa         | City of Wallowa | 1983                      | Plan to upgrade and expand in phases. No start-up date has been set for improvements   |

|            | Primary Employers  | Number of<br>Employees |
|------------|--|------------------------|
| Entorpriso | Enterprise School District - Education                           | 43                     |
| Enterprise | Enterprise School District - Education                           | 43                     |
|            | VEMCO - Fabricated Plate Metal Products (horse & stock trailers) | 12                     |
|            | Wallowa County Chieftan Inc Newspaper                            | 10                     |
|            | Ten-Neb Inc - Logging  | 6                      |
|            | Kelley Optometry Prescription Lab - Opthalmic Goods              | 6                      |
| Joseph     | Joseph School District - Education                               | 45                     |
|            | Manual Museum - Arts & Tourism                                   | 39                     |
|            | Valley Bronze - Bronze Castings                                  | 40                     |
|            | Alpine House - Assisted Living                                   | 17                     |
|            | VEMCO (Enterprise) - Fabricated Plate Metal Products (horse &    |                        |
| Lostine    | stock trailers)  | 12                     |
|            | Wallowa County Chieftan Inc. (Enterprise) - Newspaper            | 10                     |
|            | Southfork Ready Mix - Ready Mix Concrete                         | 9                      |
|            | Ten-Neb Inc (Enterprise) - Logging                               | 6                      |
|            | Kelley Optometry Prescription Lab (Enterprise)- Opthalmic Goods  |                        |
| Wallowa    | Wallowa School District - Education                              | 65                     |
|            | Wallowa Forest Products - Lumber Mill                            | 60                     |
|            | Wallowa Food City - Grocery Store                                | 6                      |
|            | Shell's Mercantile - Grocery Stores                              | 6                      |
|            | Plush West Restaurant - Restaurant                               | 5                      |

| Community  | Fire            |              |          | Distance |                  |           |
|------------|-----------------|--------------|----------|----------|------------------|-----------|
| Services   | Station(s)      | # paid and   |          | to       | <b>Emergency</b> |           |
| and        | serving         | volunteer    | Nearest  | Nearest  | Services to      | General   |
| Resources  | community       | firefighters | Hospital | Hospital | Community        | Clinic(s) |
|            |                 |              | Wallowa  |          | Ambulance        |           |
|            | Enterprise Fire |              | Memorial |          | Service, Life    |           |
| Enterprise | Department      | 24           | Hospital | local    | Flight Service   | 2         |
|            |                 |              | Wallowa  |          |                  |           |
|            | Joseph Fire     |              | Memorial |          | Ambulance        |           |
| Joseph     | Department      | 18           | Hospital | 6        | Service          | 3         |
|            | Lostine Rural   |              | Wallowa  |          |                  |           |
|            | Fire            |              | Memorial |          |                  |           |
| Lostine    | Department      | 6            | Hospital | 12       | None             | 0         |
|            | Wallowa Fire    |              | Wallowa  |          | Ambulance        |           |
|            | Department;     |              | Memorial |          | Service, Life    |           |
| Wallowa    | Wallowa RFPD    | 15           | Hospital | 17       | Flight Service   | 1         |

| Wastewater<br>Treatment<br>System | Operator           | Age of<br>Wastewater<br>Collection<br>System | Comments  | Date of<br>Last<br>Facility<br>Plan | Plans for<br>Upgrade /<br>Expansion |
|-----------------------------------|--------------------|--|---|-------------------------------------|-------------------------------------|
| Enterprise                        | City of Enterprise | 1916   | City is in compliance with DEQ regulations  | NA                                  | NA                                  |
| •                                 | City of            |  | V   |                                     |                                     |
| Joseph                            | Joseph             | 1975   | Treatment plant upgraded in 1997  | NA                                  | NA                                  |
| Lostine                           | NA                 | NA   | NA  | NA                                  | NA                                  |
| Wallowa                           | City of<br>Wallowa | 1972   | Improvement of treatment and reduction of I and I since wastewater system improvement | NA                                  | NA                                  |

| Transportation | Highways   |
|----------------|--|
| Enterprise     | Hwy 82 N/S route, local access                         |
| Joseph         | Hwy 82 N/S route, local; Hwy 3 N route, access 5 miles |
| Lostine        | Hwy 82 NW/SE route, local access                       |
| Wallowa        | Hwy 82 E/W route, local access                         |

|                | Community | Air       | Airport | Rail    | Freight |
|----------------|-----------|-----------|---------|---------|---------|
| Transportation | Air       | Passenger | Freight | Service | Service |
| Enterprise     | Yes       | No        | No      | No      | No      |
| Joseph         | Yes       | No        | No      | No      | No      |
| Lostine        | No        | No        | No      | No      | no      |
| Wallowa        | No        | NA        | NA      | Yes     | Yes     |

|            |           |              |         |          | Distance |
|------------|-----------|--------------|---------|----------|----------|
|            |           | Bus          |         |          | to       |
|            |           | Service      |         | Local    | Nearest  |
|            | Passenger | Available in | Buses   | Charter  | Bus      |
|            | Service   | Community    | Per Day | Services | Service  |
| Enterprise | No        | Yes          | NA      | Yes      | NA       |
| Joseph     | No        | Yes          | 1       | Yes      | NA       |
| Lostine    | No        | NA           | NA      | NA       | NA       |
| Wallowa    | No        | Yes          | 1       | Yes      | 0        |

Information in the Community Profiles was derived from many sources, including local, state and federal sources. The Oregon Economic and Community Development Department cannot accept responsibility for errors or omissions. Questions and comments may be directed to the department by telephone 503-986-0123, by fax 503-581-5115 or by email <a href="mailto:oedd.info@state.or.us">oedd.info@state.or.us</a>.



# Wallowa County

